

13 August 2007

# Report No. 45 Implementation of the Agreement on Movement and Access (25 July – 7 August 2007)

The United Nations<sup>1</sup> is submitting the 45<sup>th</sup> bi-weekly report on the implementation of the 15 November 2005 Agreement on Movement and Access (AMA), covering the period 25 July – 7 August 2007.

# 1. Overall Progress:

During the reporting period, Israel has allowed 5,166 Palestinians stranded in Egypt for two months to return to Gaza through Nitzana Border Crossing on the Israeli-Egyptian border and then by bus to enter Gaza via Erez Crossing. An unknown number of Palestinians such as students and medical patients are still unable to enter Egypt from Gaza at this time. Erez crossing remained open for a limited number of Palestinian senior traders, a limited number of medical cases and a small number of Palestinians working for international organizations. A single-lane conveyor belt at Karni Crossing was open for two days in this reporting period for the import of grains and animal feed with the crossing remaining closed for all other imports and exports. As a result of the Karni closure, Sufa and Kerem Shalom crossings continue to function as the alternative entry points for basic supplies. Sufa crossing does not have the appropriate infrastructure to handle food supplies and concern over the way the food products are being processed is increasing.

# Changes of note since Report No. 44 (24 July):

- **Rafah crossing** remained closed during this reporting period. It has been closed for more than 59 days, and was last open on 9 June.
- **Karni crossing** remains closed, and has been closed since 12 June. A single conveyor belt/chute for importing food grains and animal feed, was open on 2 days (30 July and 6 August) for an average of 3 hours each day (same as the previous reporting period) bringing into Gaza the equivalent of 129 truck loads of these products compared with 118 truck loads during the previous period.
- **Sufa crossing** was open on 10 days for the entry of commercial food and humanitarian aid compared with 12 days in the previous reporting period.
- **Kerem Shalom crossing** was open on 7 days during this period for the entry of commercial food supplies and humanitarian aid compared with 4 days during the previous reporting period. On 7 August, one of the Gaza Power Generating company's turbines that required maintenance in Israel passed out of Gaza through Kerem Shalom following a special coordination with the IDF.
- **Erez crossing** has been closed since 12 June to all Palestinians, except for a limited number of senior Palestinian traders who were granted special permits to cross to the West Bank and Israel, and some medical cases. Erez remained open for the movement of international personnel.
- **Obstacles to movement in the West Bank** decreased compared to the previous reporting period (from 541 to 532) which is an increase of 156 obstacles, or 41.5%, over the baseline figure of August 2005.

# 2. No Change since Report No. 44 (24 July):

• Convoys between the Gaza Strip and the West Bank:

**Truck convoys** due in mid January 2006, no discussion; implementation now 18 months overdue. **Bus convoys** due in mid December 2005, no discussion; implementation now 19 months overdue.

Ports:

**Seaport** awaiting, since November 2005, GoI assurance to donors that it will not interfere with

its operation.

**Airport** awaiting, since November 2005, commencement of discussions.

<sup>&</sup>lt;sup>1</sup> The Office of the Quartet's Special Envoy closed on 28 April. Since then the United Nations through the oPt OCHA office has assumed reporting responsibilities on the implementation of the AMA.

# Update: 25 July-07 August 07

1.	Rafah			
1.a.	Operation			
	Days open in period			
	Actual : Scheduled	0 : 14	b	0%
	Number of days experiencing a closure (total in 2-week period)	14		
	Working hours (daily ave.) <sup>a</sup>			
	Actual : Scheduled	0:12		0%
	Total working hours in period			
	Actual : Scheduled	0 : 168		0%
	Security incidents on Palestinian side of border	0	С	

- a: The actual working hours per day (ave.) is calculated on the basis of actual days open.
- b: Rafah opened for 0 days. The crossing was closed this week. (Source EU-BAM).
- c: There were no reported security incidents.

1.b. Movement: Travellers and Cargo	In	Out
Travellers through Rafah (daily ave.) <sup>d</sup>	0	0
Number of trucks (daily ave.)	n.a.	n.a.
Number of cars (daily ave.) <sup>e</sup>	0	0

- d: The travellers through Rafah (daily ave.) is calculated on the basis of scheduled days open i.e. 14 days.
- e: Pending capacity-building of the Palestinian personnel at Rafah.

1.c. Ma	nagement and Operations	YES/NO
	PA established clear operating procedures	YES
	Israel provided PA with population registry data	incomplete
	Liaison office established	YES
	PA established baggage limits	YES
	PA provided the 3rd party the list of names of workers at Rafah	YES
	Security working group established	YES
	PA customs officials clearing incoming cargo at Kerem Shalom	NO
	Kerem Shalom operating procedures being discussed	YES <sup>f</sup>

f: Working level discussions took place prior to 29 March.

n.a.= not applicable to this report

# Update: 25 July-07 August 07

Crossing Points									
a. Goods - Gaza Strip	Erez		Karni		Kerem Shalom <sup>h</sup>		Sufa <sup>h</sup>		Total
Days open in period			Primary						
Actual : Scheduled a	n.a.	-	0:12	0%	7 : n.a.	-	10:10	-	17
Number of days experiencing a closure	n.a.		12 e		n.a.		0		12
Working hours (daily ave.)		_'							
Actual : Scheduled b	n.a.	-	0.0 : 13.5 e	0%	n.a.	-	n.a. : 7.5 i	-	0
Utilization ratio c	n.a.		no data		n.a.		n.a.		
Total working hours in period		_'							
Actual : Scheduled	n.a.	-	0:162	0%	n.a.	-	n.a.	-	0.
Number of trucks out (daily ave.)									
Actual : Scheduled	n.a.	-	0:400 f	0%	n.a.	-	n.a.	-	0.
Agricultural	n.a.		0.0		n.a.		n.a.		0.
Non-Agricultural	n.a.		0.0		n.a.		n.a.		0.
Number of trucks in (daily ave.)	n.a.		0 a		n.a.		10		0
Security incidents on Palestinian side of the crossing <sup>d</sup>	0		0		0		0		0

. People - Gaza Strip		Erez		Karni		Kerem Shalom		Sufa			Tota			
Days open in period	Primary													
Actual : Scheduled	14 :	14 j	100%	n.a	а.	-	n.a	ì.	-	n.a	a.	-	1	14
Number of days experiencing a closure	0	)		n.a	а.		n.a	a.		n.a	а.			0
Working hours (daily ave.)														
Actual : Scheduled b	n.a. :	16.0 k	n.a.	n.a	а.	-	n.a	a.	-	n.a	а.	-	n.	a.
Total working hours in period														
Actual : Scheduled	n.a. : 224		n.a.	n.a	a.	-	n.a	ā.	-	n.a	ā.	-	n.	a.
Travellers through crossing (daily ave.)	Traders	Workers		In	Out		In	Out		In	Out		Traders	Worke
	0	0		n.a.	n.a.		n.a.	n.a.		n.a.	n.a.		0	0

- a: Karni crossing is scheduled to operate six days per week (closed Saturdays), Sufa to operate five days (closed Fridays and Saturdays) and there are no scheduled operating days for Kerem Shalom crossing which is open peridocially for humanitarian goods only.
- b: The actual working hours per day (ave.) is calculated on the basis of actual days open i.e. 0 days for Karni and 14 days for Erez.

  All other averages are calculated on the basis of scheduled days open.
- c: Ratio of actual vs. planned working hours of scanners and cells.
- d: There were no reported security incidents during the reporting period.
- e: Karni was not open during the reporting period. One grain conveyor was open on 2 days for food and animal feed.
- f: Total truckloads of exported goods was 0 during the reporting period. The daily average number of trucks is calculated on the basis of scheduled days open i.e. 12 (source: PalTrade).
- g: Total truckloads of imports during reporting period was 129. (In addition 0 truckloads of aggregates were imported through Karni). The daily average number of trucks is calculated on the basis of scheduled days open i.e. 12 (source: PalTrade).
- h: Kerem Shalom and Sufa may operate as alternative commercial crossing points when Karni is closed. Kerem Shalom is used for humanitarian goods and Sufa for aggregates (construction materials).
- i: According to the Israeli DCL, Sufa crossing is scheduled to open between 08:30 and 15:00 hours.
- j: Erez remains closed for Palestinian workers since 12 March 2006. The crossing is open for limited number of senior traders with valid permits: according to the MoNE, permits are only being granted to senior traders who are at least 35 years old and married with children. Some critical Palestinian humanitarian cases are also permitted to cross subject to prior coordination with IDF.
- k: According to the Israeli DCL, Erez crossing is scheduled to open for Palestinians between 06:00 and 22:00 hours.n.a.= not applicable to this report

lanagement and Operations - Gaza Strip		YES/NO
New and additional scanner installed at Karni by 31 December 2005		NO
Common management system adopted by both parties		NO
New generation of x-ray equipment installed and used		NO
Passages protected on the Palestinian side of the border		NO
	Training program in place	NO
	Security equipment installed	NO
PA established a unified system of border management		NO
Management system developed for Karni applied to Erez and Kerem Shalom		NO

2.4Management and Operations - West Bank	Tarkumiya	Jalame	Sha'ar Ephraim
Israel put in place similar arrangements to make West Bank passages fully operational	NO	NO	NO
Operational procedures developed for those passages	NO	NO	NO

# Update: 25 July-07 August 07

Gaza Strip Seaport							
	YES/NO						
Gol assured donors that it will not interfere with operation of seaport / letter s	sent NO						
Tripartite committee to develop security and other arrangements for the port	established NO						

Gaza Strip Airport	
	YES/NO
Discussions continuing on security, construction and operations issues	NO

nk Between Gaza and the West Bank								
onvoys		YES/NO						
Bus convoys established by December 15 2005	Bus convoys established by December 15 2005							
Truck convoys established by January 15 2006	NO							
Detailed implementation arrangements worked out	Detailed implementation arrangements worked out							
Buses (both directions - ave. in period)								
Number of convoys per day	0							
Number of people per day	0							
Trucks (both directions - ave. in period)								
Number of convoys per day	0							
Number of trucks per day	0							

Movement Within the West Bank									
Obstacle reduction			YES/NO						
Work ongoing to establish a plan to reduce obstacles									
Plan to reduce obstacles completed by 31 December 2005	Plan to reduce obstacles completed by 31 December 2005								
	Current	Baseline	% increase over						
	count	(1 Aug 05) <sup>b</sup>	baseline						
Number of identified obstacles <sup>a</sup>	532	376	41.5%						
of which manned	86	59	45.8%						
of which unmanned	446	317	40.7%						

a: OCHA compiles several times a year a comprehensive count of physical obstacles to Palestinian movement in the West Bank. The figures reported here are based on field observations only.

b: This first figure was agreed upon by OCHA and the IDF in August 2005 and is used as the baseline for the AMA.

#### Trend Analysis - Traveller crossing points


Rafah	Baseline	Period 35	Period 36	Period 37	Period 38	Period 39	Period 40	Period 41	Period 42	Period 43	Period 44	Period 45
Naiaii	Jan 04 - Jun 05	7-20 Mar	21 Mar - 3 Apr	4 -17 April 07	18 Apr - 1 May 07	02 - 15 May 0	16 - 29 May 0	0 May - 12 Jui	13 - 26 June	7 June - 10 Ju	11 - 24 July	25 July-7August 07
Working hours per day (ave.)												
Actual	no data	3.2	3.4	4.6	2.7	2.6	1.6	3.1	0.0	0.0	0.0	0.0
Scheduled	no data	12	12	12	12	12	12	12	12	12	12	12
Days open in period												
Actual	n.a.	7	6	7	4	4	2	5	0	0	0	0
Scheduled	n.a.	14	14	14	14	14	14	14	14	14	14	14
Number of days experiencing a closure (total in period)	2.8 (ave.)	7	8	7	10	10	12	9	14	14	14	14
Travellers through Rafah in (daily ave.)	286	225	323	459	281	314	215	337	0	0	0	0
Travellers through Rafah out (daily ave.)	297	506	291	513	307	367	195	511	0	0	0	0
No. of trucks out (daily ave.)	0	n.a.	n.a.	n.a.	n.a.	n.a.	n.a.	n.a.	n.a.	n.a.	n.a.	n.a.
No. of cars in (daily ave. <sup>a</sup>	0	0	0	0	0	0	0	0	0	0	0	0
No. of cars out (daily ave. a	0	0	0	0	0	0	0	0	0	0	0	0
Security incidents on Palestinian side of border	no data	0	0	0	0	1	0	0	0	0	0	0


a: Pending capacity-building of the Palestinian personnel at Rafah.

Erez	Baseline	Period 35	Period 36	Period 37								
2.02	Jan 04 - Jun 05	7-20 Mar	21 Mar - 3 Apr	4 - 17 April 07								
Working hours per day (ave.)												
Actual	no data	n.a.	n.a.	n.a.	n.a.	n.a.	n.a.	n.a.	n.a.	n.a.	n.a.	n.a.
Scheduled	no data	16.5	16.5	16.0	16.0	16.0	16.0	16.0	16.0	16.0	16.0	16.0
Days open in period												
Actual	n.a.	14	11	7	11	14	13	13	0	7	14	14
Scheduled	n.a.	14	11	7	11	14	13	14	14	14	14	14
Number of days experiencing a closure (total in period)	7.6 (ave.)	0	0	0	0	0	0	1	14	7	0	0
Workers & traders in (daily ave.)	no data	no data	no data	no data	no data	no data	no data	no data	no data	no data	no data	no data
Workers & traders out (daily ave.)	1,841	329	371	193	284	331	319	585	0	0	0	0
Security incidents on the Palestinian side of the crossing	no data	0	0	0	0	0	0	0	0	0	0	0

n.a.= not applicable to this report








#### Trend Analysis - Goods traffic crossing points

Karni	Baseline	Period 35	Period 36	Period 37	Period 38	Period 39	Period 40	Period 41	Period 42	Period 43	Period 44	Period 45
Kaim	Jan 04 - Jun 05	7-20 Mar	21 Mar - 3 Apr	4 -17 April 07	18 Apr - 1 May 07	02 - 15 May 07	16 - 29 May 07	30 May - 12 June	13 - 26 June	27 June - 10 July	11 - 24 July	25 July-7August 07
Working hours per day (ave.)												
Actual	no data	6.9	5.8	7.9	9.7	8.2	5.1	7.1	0.0	0.0	0.0	0.0
Scheduled	no data	13.5	13.5	13.5	13.5	13.5	13.5	13.5	13.5	13.5	13.5	13.5
Utilization ratio <sup>b</sup>	no data	no data	no data	no data	no data	no data	no data	no data	no data	no data	no data	no data
Days open in period												
Actual	n.a.	11	11	10	11	11	8	11	0	0	0	0
Scheduled <sup>c</sup>	n.a.	12	11	11	11	12	12	12	12	12	12	12
Number of days experiencing a closure (total in period)	2.2 (ave.)	1	0	1	0	1	4	1	12	12	12	12
Number of trucks out (daily ave.)	23	44.3	40.2	48.5	56.3	31.7	11.8	31.4	0.0	0.0	0.0	0.0
Agricultural	no data	28.7	24.7	29.5	31.4	13.8	2.2	4.7	0.0	0.0	0.0	0.0
Non-Agricultural	no data	15.7	15.5	19.0	24.9	17.9	9.7	26.8	0.0	0.0	0.0	0.0
Number of trucks scheduled out (daily ave.)	no data	400	400	400	400	400	400	400	400	400	400	400
Number of trucks in (daily ave.)d	205	212	212	236	285	237	137	238	0	15	0	0
Security incidents on Palestinian side of the crossing	no data	0	0	0	0	0	0	0	0	0	0	0


b: Ratio of actual vs. planned working hours of scanners and cells. c: Kami is closed on Saturdays. d: This figure does not include aggregates. Source: PalTrade.

Erez	Baseline	Period 35	Period 36	Period 37	Period 38	Period 39	Period 40	Period 41	Period 42	Period 43	Period 44	Period 45
2102	Jan 04 - Jun 05	7-20 Mar	21 Mar - 3 Apr	4 -17 April 07	18 Apr - 1 May 07	02 - 15 May 07	16 - 29 May 07	30 May - 12 June	13 - 26 June	27 June - 10 July	11 - 24 July	25 July-7August 07
Working hours per day (ave.)												
Actual	n.a.	n.a.	n.a.	n.a.	n.a.	n.a.	n.a.	n.a.	n.a.	n.a.	n.a.	n.a.
Scheduled	n.a.	n.a.	n.a.	n.a.	n.a.	n.a.	n.a.	n.a.	n.a.	n.a.	n.a.	n.a.
Days open in period												
Actual	n.a.	n.a.	n.a.	n.a.	n.a.	n.a.	n.a.	n.a.	n.a.	n.a.	n.a.	n.a.
Scheduled	n.a.	n.a.	n.a.	n.a.	n.a.	n.a.	n.a.	n.a.	n.a.	n.a.	n.a.	n.a.
Number of trucks out (daily ave.)	n.a.	n.a.	n.a.	n.a.	n.a.	n.a.	n.a.	n.a.	n.a.	n.a.	n.a.	n.a.
Agricultural	n.a.	n.a.	n.a.	n.a.	n.a.	n.a.	n.a.	n.a.	n.a.	n.a.	n.a.	n.a.
Non-Agricultural	n.a.	n.a.	n.a.	n.a.	n.a.	n.a.	n.a.	n.a.	n.a.	n.a.	n.a.	n.a.
Number of trucks scheduled out (daily ave.)	n.a.	n.a.	n.a.	n.a.	n.a.	n.a.	n.a.	n.a.	n.a.	n.a.	n.a.	n.a.
Number of trucks in (daily ave.)	n.a.	n.a.	n.a.	n.a.	n.a.	n.a.	n.a.	n.a.	n.a.	n.a.	n.a.	n.a.










#### Trend Analysis - Goods traffic crossing points (continued)


Kerem Shalom	Baseline	Period 35	Period 36	Period 37	Period 38	Period 39	Period 40	Period 41	Period 42	Period 43	Period 44	Period 45
rtorom onarom	Jan 04 - Jun 05	7-20 Mar	21 Mar - 3 Apr	4 -17 April 07	18 Apr - 1 May 07	02 - 15 May 07	16 - 29 May 07	30 May - 12 June	13 - 26 June	27 June - 10 July	11 - 24 July	25 July-7August 07
Working hours per day (ave.)												
Actual	n.a.	n.a.	n.a.	n.a.	n.a.	n.a.	n.a.	n.a.	n.a.	n.a.	n.a.	n.a.
Scheduled	n.a.	n.a.	n.a.	n.a.	n.a.	n.a.	n.a.	n.a.	n.a.	n.a.	n.a.	n.a.
Days open in period												
Actual	n.a.	2	2	5	1	2	1	0	5	14	4	7
Scheduled	n.a.	n.a.	n.a.	n.a.	n.a.	n.a.	n.a.	n.a.	n.a.	n.a.	n.a.	n.a.
Number of days experiencing a closure (total in 2 week period	n.a.	n.a.	n.a.	n.a.	n.a.	n.a.	n.a.	n.a.	n.a.	n.a.	n.a.	n.a.
Number of trucks out (daily ave.)												
Agricultural	n.a.	n.a.	n.a.	n.a.	n.a.	n.a.	n.a.	n.a.	n.a.	n.a.	n.a.	n.a.
Non-Agricultural	n.a.	n.a.	n.a.	n.a.	n.a.	n.a.	n.a.	n.a.	n.a.	n.a.	n.a.	n.a.
Number of trucks scheduled out (daily ave.)	n.a.	n.a.	n.a.	n.a.	n.a.	n.a.	n.a.	n.a.	n.a.	n.a.	n.a.	n.a.
Number of trucks in (daily ave.)	n.a.	no data	no data	no data	no data	no data	no data	no data	no data	no data	no data	no data
Security incidents on Palestinian side of the crossing	n.a.	0	0	0	0	0	0	0	0	0	0	0



#### Trend Analysis - other

Convoys		Baseline	Period 35	Period 36	Period 37	Period 38	Period 39	Period 40	Period 41	Period 42	Period 43	Period 44	Period 45
333			7-20 Mar	21 Mar - 3 Apr	4 -17 April 07	18 Apr - 1 May 07	02 - 15 May 07	16 - 29 May 07	30 May - 12 June	13 - 26 June	27 June - 10 July	11 - 24 July	25 July-7August 07
Buses (both directions)													
	No. of convoys per day	0	0	0	0	0	0	0	0	0	0	0	0
	No. of people per day	0	0	0	0	0	0	0	0	0	0	0	0
Trucks (both directions)													
	No. of convoys per day	0	0	0	0	0	0	0	0	0	0	0	0
	No. of trucks per day	0	0	0	0	0	0	0	0	0	0	0	0

Movement within the West Bank	First figure <sup>e</sup>	Period 35	Period 36	Period 37	Period 38	Period 39	Period 40	Period 41	Period 42	Period 43	Period 44	Period 45
	1 Aug 05	7-20 Mar	21 Mar - 3 Apr	4 -17 April 07	18 Apr - 1 May 07	02 - 15 May 07	16 - 29 May 07	30 May - 12 June	13 - 26 June	27 June - 10 July	11 - 24 July	25 July-7August 07
No. of identified obstacles	376	549	548	539	537	549	553	554	556	539	541	532
of which manned	59	84	83	86	86	86	86	86	85	86	86	86
of which unmanned	317	465	465	453	451	463	467	468	471	453	455	446



n.a.= not applicable to this report

e: This first figure was agreed upon by OCHA and the IDF and is used as the baseline.

# Technical notes to the Report on the Implementation of the Agreement on Movement and Access

The AMA is primarily concerned with the movement of Palestinians and commercial goods traffic into and out of the Gaza Strip. However there is also movement of humanitarian workers and goods across some of the checkpoints which is included in some of the figures. To clarify the reporting figures an explanation of the AMA report for each crossing follows:

# 1. Rafah. There are two parts to the AMA:

- a. personnel movement into and out of Egypt. The AMA reports the crossing open only when it is open for Palestinian ID card holders. Others may cross with prior agreement. The AMA report details only Palestinian ID card holder movement. The crossing was opened by 25 November 2005, as scheduled in the AMA. It is monitored by the EU Border Assistance Mission (EU BAM).
- b. *commercial goods traffic* export to Egypt. To date there has been no movement of commercial goods through Rafah.

The EU-BAM monitors are based in Israel and travel to Rafah via Kerem Shalom when Israeli security concerns allow for both Rafah and Kerem Shalom to be open.

#### 2 Karni

- a. commercial goods traffic. Karni is the primary crossing point for commercial goods into and out of the Gaza Strip. The crossing point is reported 'open' if it is open for imports and/or exports. The AMA states that the target for the number of export trucks passing through Karni out of the Gaza Strip was 150 by the end of 2005, rising to a target of 400 by the end of 2006. Thus the scheduled figure in the table on p3 is set at 150 (the agreed minimum) but the graphical representation of the target in the trend analysis (p6) shows a dotted line rising to 400 from December 2006.
- b. *personnel movement* to and from Israel/the West Bank. Karni is a back-up for personnel movement (for use when Erez is closed). Thus there are no scheduled working days for personnel movement.
- c. humanitarian goods. Karni is also a crossing point for humanitarian goods into the Gaza Strip.

  The truckloads of 'goods in' reported on p2 include both commercial and humanitarian goods.

  Current data sources do not distinguish between humanitarian and commercial goods.

### 3. **Erez**.

- a. *personnel movement* (workers and traders) to and from Israel/the West Bank. Erez is the primary crossing point for people into and out of the Gaza Strip. .
- b. commercial goods traffic to and from Israel/the West Bank. Erez is a back up for commercial goods movement (for use when Karni is closed). Thus there are no scheduled working days for goods.
- c. *humanitarian movement*. International humanitarian staff may cross with prior agreement but are not included in the AMA reports.

#### 4. Sufa.

a. *commercial goods*, specifically aggregates for construction, although other commercial goods may be imported to the Gaza Strip through Sufa periodically. Sufa is reported as 'open' whenever it is open for aggregates, other commercial goods or humanitarian goods. There are no scheduled opening days or hours in the AMA.

# 5. Kerem Shalom.

- a. humanitarian goods. Kerem Shalom is an alternative entry point for humanitarian goods.
- b. commercial goods traffic to and from Israel/the West Bank. The Palestinian Authority have refused to accept Kerem Shalom as an alternative commercial crossing point as it is located in Israel. Kerem Shalom is reported as 'open' whenever it is open for humanitarian goods. There are no scheduled opening days or hours in the AMA.

## 6. General

The 'number of days experiencing a closure' is actually the number of scheduled days that a checkpoint is completely closed for reasons other than a mutually agreed holiday. The agreement does not define a 'closure'. Where a checkpoint is closed for only a few hours during the day (or opens late/closes early) it is recorded as 'open'.

30/07/07