

Report No. 50 Implementation of the Agreement on Movement and Access (3 - 16 Oct 2007)

The United Nations¹ is submitting the 50th bi-weekly report on the implementation of the 15 November 2005 Agreement on Movement and Access (AMA), covering the period 3 - 16 October 2007.

Overall Progress:

Rafah and Karni crossings have now been closed for four months. Sufa and Kerem Shalom continue to function as the principal alternative entry points for commercial and humanitarian supplies, though Sufa still lacks the appropriate infrastructure to handle food and medical supplies. A single-lane conveyor belt at Karni was open for the import of wheat grain and animal feed for four days compared to five days in the previous reporting period. The quantity of goods imported into Gaza continues to decline. A total of 617 truckloads, including 48 for humanitarian agencies, were allowed entry into Gaza during this reporting period, compared to 633 truckloads in the previous period.

As of 12 October, new working hours were institutionalized at the Erez terminal. The crossing is now closed from 15:00 on Fridays to 07:00 on Sundays. During the reporting period, Erez crossing was open on all 13 scheduled days for people with special coordination arrangements with the Israeli District Civil Liaison, including a limited number of patients, aid workers and traders. No other Palestinians are allowed to cross.

Changes of note since Report No. 49 (2 October):

- Rafah crossing has now been closed for the movement of people for 129 days (last open on 9 June).
- **Karni** crossing has been closed since 12 June for the movement of goods in and out of Gaza. A single conveyor belt/chute for wheat grain and animal feed was open on four days (8, 9, 15 and 16 October) for a total of 32 hours, compared to 35 hours in the previous period. A total of 239 truckloads of grains and animal feed entered Gaza, compared to 327 in the previous reporting period.
- Sufa crossing was open on 6 out of the 9 scheduled operating days for the entry of commercial and humanitarian supplies (same as previous reporting period). An equivalent of 183 truckloads crossed into Gaza through Sufa compared to 124 truckloads during the previous reporting period. Sufa crossing remains closed for the import of construction materials.
- **Kerem Shalom** crossing was open on five days during this period for the entry of commercial and humanitarian goods (same as previous reporting period). An equivalent of 195 truckloads crossed into Gaza through Kerem Shalom, compared to 182 truckloads during the previous reporting period.
- **Erez** crossing has been closed since 12 June to all Palestinians, except for a limited number of senior Palestinian traders and Palestinian staff from international organizations who were granted special permits to cross to the West Bank and Israel, and some medical cases. As of 12 October, the Erez terminal is now closed from 15:00 on Fridays to 07:00 on Sundays.
- Obstacles to movement in the West Bank remained the same since the previous reporting period. 563 obstacles currently exist, an increase of 187 obstacles, or 33%, over the baseline figure of August 2005.

No Change since Report No. 49 (2 October):

Convoys between the Gaza Strip and the West Bank:

Truck convoys Implementation now 20 months overdue (since mid-January 2006). **Bus convoys** Implementation now 21 months overdue (since mid-December 2005).

Ports:

Seaport Awaiting GoI assurance of non-interference with seaport operation. **Airport** Awaiting commencement of discussions since November 2005.

¹ The Office of the Quartet's Special Envoy closed on 28 April. Since then, the United Nations, through the OCHA oPt office, has assumed reporting responsibilities on the implementation of the AMA.

Update: 3 - 16 October 2007

1.	Rafah			
1.a.	Operation			
	Days open in period			
	Actual : Scheduled	0 : 14	b	0%
	Number of days experiencing a closure (total in 2-week period)	14		
	Working hours (daily ave.) ^a			
	Actual : Scheduled	0 : 12		0%
	Total working hours in period			
	Actual : Scheduled	0 : 168		0%
	Security incidents on Palestinian side of border	0	С	

- a: The actual working hours per day (ave.) is calculated on the basis of actual days open.
- b: Rafah opened for 0 days. The crossing was closed this week. (Source EU-BAM).
- c: There were no reported security incidents.

1.b. Movement: Travellers and Cargo	In	Out
Travellers through Rafah (daily ave.) ^d	0	0
Number of trucks (daily ave.)	n.a.	n.a.
Number of cars (daily ave.) ^e	0	0

- d: The travellers through Rafah (daily ave.) is calculated on the basis of scheduled days open i.e. 14 days.
- e: Pending capacity-building of the Palestinian personnel at Rafah.

1.c. Management and Operations		YES/NO
PA established clear operating proc	cedures	YES
Israel provided PA with population r	egistry data	Incomplete
Liaison office established		YES
PA established baggage limits		YES
PA provided the 3rd party the list of	names of workers at Rafah	YES
Security working group established		YES
PA customs officials clearing incom	ing cargo at Kerem Shalom	NO
Kerem Shalom operating procedure	es being discussed	YES ^f

f: Working level discussions took place prior to 29 March.

n.a.= not applicable to this report

Update: 3 - 16 October 2007

Crossing Points									
Goods - Gaza Strip	Erez		Karni		Kerem Shal	om ^h	Sufa ^h		Total
Days open in period			Primary						
Actual : Scheduled ^a	n.a.	-	0:12	0%	5 : n.a.	-	6:9	-	11
Number of days experiencing a closure	n.a.		12 ^e		n.a.		3		15
Working hours (daily ave.)									
Actual : Scheduled ^b	n.a.	-	0.0 : 13.5 e	0%	n.a.	-	n.a. i	-	0
Utilization ratio c	n.a.		no data		n.a.		n.a.		
Total working hours in period		,							
Actual : Scheduled	n.a.	-	0:162	0%	n.a.	-	n.a.	-	0.
Number of trucks out (daily ave.)									
Actual : Scheduled	n.a.	-	0:400 f	0%	n.a.	-	n.a.	-	0.
Agricultural	n.a.		0.0		n.a.		n.a.		0.
Non-Agricultural	n.a.		0.0		n.a.		n.a.		0.
Number of trucks in (daily ave.)	n.a.		0 g		n.a.		n.a.		0
Security incidents on Palestinian side of the crossing ^d	0		0		0		0		0

People - Gaza Strip		Erez			Karni		Kere	m Sha	lom		Sufa		To	tal
Days open in period		Primary	′											
Actual : Scheduled	13 :	14 j	93%	n.a	a.	-	n.a	a.	-	n.a	ì.	-	1	3
Number of days experiencing a closure	1			n.a	a.		n.a	ā.		n.a	ì.		1	
Working hours (daily ave.)			•											
Actual : Scheduled ^b	n.a. :	16.0 k	n.a.	n.a	a.	-	n.a	a.	-	n.a	ì.	-	n.	a.
Total working hours in period														
Actual : Scheduled	n.a. :	224	n.a.	n.a	a.	-	n.a	а.	-	n.a	ì.	-	n.	a.
Travellers through crossing (daily ave.) i	Traders	Workers		In	Out		In	Out		In	Out		Traders	Worke
	1	0		n.a.	n.a.		n.a.	n.a.		n.a.	n.a.		1	0

- a: Karni crossing is scheduled to operate six days per week (closed Saturdays) while Sufa is scheduled to operate five days per week (closed Fridays and Saturdays). There are no scheduled operating days for Kerem Shalom crossing which is open periodically for humanitarian goods only.
- b: The actual working hours per day (ave.) is calculated on the basis of actual days open i.e. 0 days for Karni and 13 days for Erez.

 All other averages are calculated on the basis of scheduled days open.
- c: Ratio of actual vs. planned working hours of scanners and cells.
- d: There were no reported security incidents during the reporting period.
- e: Karni was not open during the reporting period. One single-lane conveyor belt / chute at Karni crossing was open for about 32 hours for the entry of wheat grain and animal feed on 8, 9, 15 and 16 October.
- f: Total truckloads of exported goods was 0 during the reporting period. The daily average number of trucks is calculated on the basis of scheduled days open i.e. 12 (source: PalTrade).
- g: During the reporting period, the total number of truckloads of imports via the open Karni conveyor belt was 239. (In addition, 0 truckloads of aggregates were imported through Karni). The daily average number of trucks is calculated on the basis of scheduled days open i.e. 12 (source: PalTrade).
- h: Kerem Shalom and Sufa may operate as alternative commercial crossing points when Karni is closed. Traditionally, Kerem Shalom was used for humanitarian goods and Sufa for aggregates (construction materials). Since the Hamas takeover of Gaza in mid-June, Sufa has been used for humanitarian goods as well.
- i: According to the Israeli DCL, Sufa crossing is scheduled to open between 08:30 and 15:00 hours.
- j: During this reporting period, Erez crossing was closed for all Palestinians. It has been closed for Palestinian workers since 12 March 2006. Only a few critical Palestinian humanitarian cases and senior traders were permitted to cross subject to coordination with the IDF (source: COGAT).
- k: According to the Israeli DCL, Erez crossing is scheduled to open for Palestinians between 06:00 and 22:00 hours. As of 12 October, the Erez terminal closes from 15:00 on Fridays to 07:00 on Sundays.
 - n.a.= not applicable to this report

Management and Operations - Gaza Strip	YES/NO
New and additional scanner installed at Karni by 31 December 2005	NO
Common management system adopted by both parties	NO
New generation of x-ray equipment installed and used	NO
Passages protected on the Palestinian side of the border	NO
Training program in place	NO
Security equipment installed	NO
PA established a unified system of border management	NO
Management system developed for Karni applied to Erez and Kerem Shalom	NO

2.4Management and Operations - West Bank	Tarkumiya	Jalame	Sha'ar Ephraim
Israel put in place similar arrangements to make West Bank passages fully operational	NO	NO	NO
Operational procedures developed for those passages	NO	NO	NO

Update: 3 - 16 October 2007

Gaza Strip Seaport	
	YES/NO
Gol assured donors that it will not interfere with operation of seaport / letter sent	NO
Tripartite committee to develop security and other arrangements for the port establis	shed NO

Gaza Strip Airport	
	YES/NO
Discussions continuing on security, construction and operations issues	NO

nk Between Gaza and the West Bank		
ovoys		YES/NO
Bus convoys established by December 15 2005		NO
Truck convoys established by January 15 2006		NO
Detailed implementation arrangements worked out		NO
Buses (both directions - ave. in period)		
Number of convoys per day	0	
Number of people per day	0	
Trucks (both directions - ave. in period)		
Number of convoys per day	0	
Number of trucks per day	0	

Moveme	nt Within the West Bank			
Obstacle r	reduction			YES/NO
٧	Vork ongoing to establish a plan to reduce obstacles			NO
P	Plan to reduce obstacles completed by 31 December 2005			NO
		Current	Baseline	% increase over
		count	(1 Aug 05) ^b	baseline
N	lumber of identified obstacles ^a	563	376	49.7%
	of which manned	88	59	49.2%
	of which unmanned	475	317	49.8%

a: OCHA compiles several times a year a comprehensive count of physical obstacles to Palestinian movement in the West Bank. The figures reported here are based on field observations only. Since 15 September, OCHA does not count checkpoints on the Green Line in the total closure number.

b: This first figure was agreed upon by OCHA and the IDF in August 2005 and is used as the baseline for the AMA.

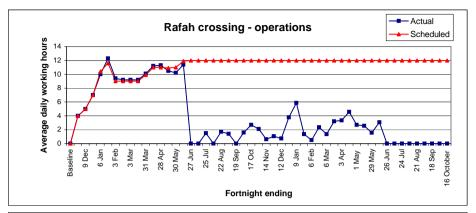
Trend Analysis - Traveller crossing points

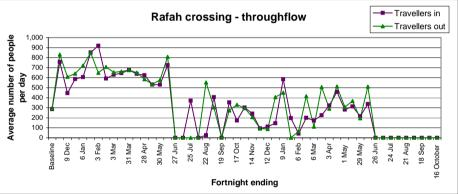
Rafah	Baseline	Period 49	Period 50
rtalan	Jan 04 - Jun 05	19 Sep - 2 Oct 07	3 - 16 Oct 07
Working hours per day (ave.)			
Actual	no data	0.0	0.0
Scheduled	no data	12	12
Days open in period			
Actual	n.a.	0	0
Scheduled	n.a.	14	14
Number of days experiencing a closure (total in period)	2.8 (ave.)	14	14
Travellers through Rafah in (daily ave.)	286	0	0
Travellers through Rafah out (daily ave.)	297	0	0
No. of trucks out (daily ave.)	0	n.a.	n.a.
No. of cars in (daily ave.) ^a	0	0	0
No. of cars out (daily ave.) ^a	0	0	0
Security incidents on Palestinian side of border	no data	0	0

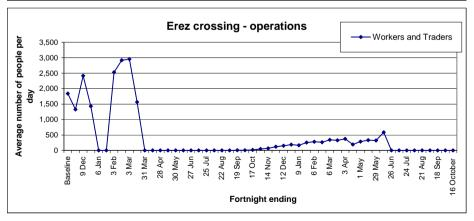
a: Pending capacity-building of the Palestinian personnel at Rafah.

Erez	Baseline	Period 49	Period 50
	Jan 04 - Jun 05	19 Sep - 2 Oct 07	3 - 16 Oct 07
Working hours per day (ave.)			
Actual	no data	n.a.	n.a.
Scheduled	no data	16.0	16.0
Days open in period			
Actual	n.a.	10	13
Scheduled	n.a.	14	14
Number of days experiencing a closure (total in period)	7.6 (ave.)	4	1
Workers & traders in (daily ave.)	no data	no data	no data
Workers & traders out (daily ave.)	1,841	0	1
Security incidents on the Palestinian side of the crossing	no data	0	0









Trend Analysis - Goods traffic crossing points

Karni	Baseline	Period 49	Period 50
Ttai iii	Jan 04 - Jun 05	19 Sep - 2 Oct 07	3 - 16 Oct 07
Working hours per day (ave.)			
Actual	no data	0.0	0.0
Scheduled	no data	13.5	13.5
Utilization ratio b	no data	no data	no data
Days open in period			
Actual	n.a.	0	0
Scheduled ^c	n.a.	12	12
Number of days experiencing a closure (total in period)	2.2 (ave.)	12	12
Number of trucks out (daily ave.)	23	0.0	0.0
Agricultural Agricultural	no data	0.0	0.0
Non-Agricultural	no data	0.0	0.0
Number of trucks scheduled out (daily ave.)	no data	400	400
Number of trucks in (daily ave.) ^d	205	0	0
Security incidents on Palestinian side of the crossing	no data	0	0

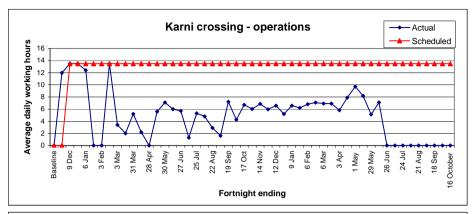


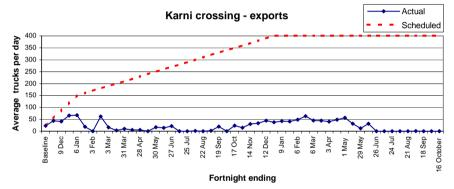
c: Karni is closed on Saturdays.

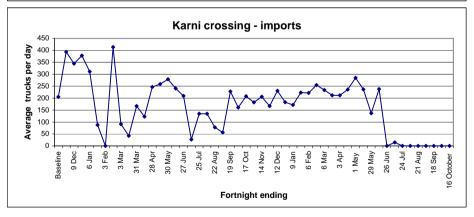
Source: PalTrade.

Erez	Baseline	Period 49	Period 50
	Jan 04 - Jun 05	19 Sep - 2 Oct 07	3 - 16 Oct 07
Working hours per day (ave.)			
Actual	n.a.	n.a.	n.a.
Scheduled	n.a.	n.a.	n.a.
Days open in period			
Actual	n.a.	n.a.	n.a.
Scheduled	n.a.	n.a.	n.a.
Number of trucks out (daily ave.)	n.a.	n.a.	n.a.
Agricultural	n.a.	n.a.	n.a.
Non-Agricultural	n.a.	n.a.	n.a.
Number of trucks scheduled out (daily ave.)	n.a.	n.a.	n.a.
Number of trucks in (daily ave.)	n.a.	n.a.	n.a.





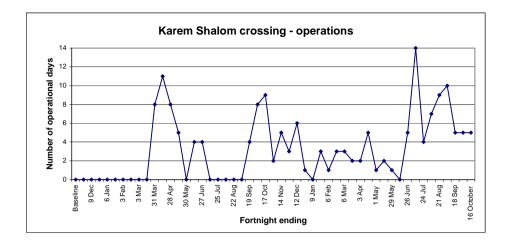




d: This figure does not include aggregates.

Trend Analysis - Goods traffic crossing points (continued)

Kerem Shalom	Baseline	Period 49	Period 50
	Jan 04 - Jun 05	19 Sep - 2 Oct 07	3 - 16 Oct 07
Working hours per day (ave.)			
Actual	n.a.	n.a.	n.a.
Scheduled	n.a.	n.a.	n.a.
Days open in period			
Actual	n.a.	5	5
Scheduled	n.a.	n.a.	n.a.
Number of days experiencing a closure (total in 2 week period)	n.a.	n.a.	n.a.
Number of trucks out (daily ave.)			
Agricultural Agricultural	n.a.	n.a.	n.a.
Non-Agricultural	n.a.	n.a.	n.a.
Number of trucks scheduled out (daily ave.)	n.a.	n.a.	n.a.
Number of trucks in (daily ave.)	n.a.	no data	no data
Security incidents on Palestinian side of the crossing	n.a.	0	0

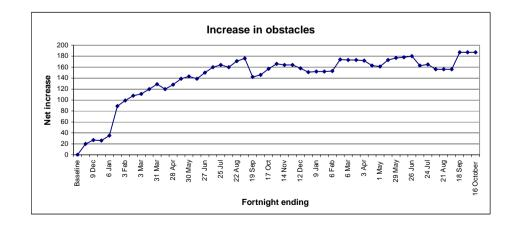


Trend Analysis - other

Convoys	Baseline	Period 49	Period 50
	Jan 04 - Jun 05	19 Sep - 2 Oct 07	3 - 16 Oct 07
Buses (both directions)			
No. of convoys per day	0	0	0
No. of people per day	0	0	0
Trucks (both directions)			
No. of convoys per day	0	0	0
No. of trucks per day	0	0	0

Movement within the West Bank	First figure ^e 1 Aug 05	Period 49 19 Sep - 2 Oct 07	Period 50 3 - 16 Oct 07
No. of identified obstacles	376	563	563
of which manned	59	88	88
of which unmanned	317	475	475

e: This first figure was agreed upon by OCHA and the IDF and is used as the baseline.



n.a.= not applicable to this report

Technical notes to the Report on the Implementation of the Agreement on Movement and Access

The AMA is primarily concerned with the movement of Palestinians and commercial goods traffic into and out of the Gaza Strip. However, movement of humanitarian workers and goods across some of the checkpoints is also included in some of the figures. To clarify the reporting figures, an explanation of the AMA report for each crossing follows:

- 1. **Rafah**. Rafah crossing was opened by 25 November 2005, as scheduled in the AMA. It is monitored by the EU Border Assistance Mission (EU BAM). There are two aspects of movement through Rafah monitored by the AMA report:
 - a. *Movement of people* into and out of Egypt. The AMA report details only Palestinian ID card holder movement. The AMA reports the crossing open only when it is open for Palestinian ID card holders. Others may cross with prior agreement.
 - b. *Commercial goods traffic* export to Egypt. To date there has been no movement of commercial goods through Rafah.

The EU-BAM monitors are based in Israel and travel to Rafah via Kerem Shalom when both Rafah and Kerem Shalom are open.

2. Karni.

- a. Commercial goods traffic. Karni is the primary crossing point for commercial goods into and out of the Gaza Strip. The crossing point is reported 'open' if it is open for imports and/or exports. The AMA states that the target for the number of trucks passing through Karni out of the Gaza Strip was 150 by the end of 2005, rising to a target of 400 by the end of 2006. Thus, the scheduled figure in the table on page 3 is set at 150 (the agreed minimum) but the graphical representation of the target in the trend analysis (page 6) shows a dotted line rising to 400 from December 2006.
- b. *Movement of people* to and from Israel/the West Bank. Karni is a back up for personnel movement (for use when Erez is closed). Thus, there are no scheduled working days for personnel movement.
- c. *Humanitarian goods*. Karni is also a crossing point for humanitarian goods into the Gaza Strip. The truckloads of 'goods in' reported on page 2 include both commercial and humanitarian goods. Current data sources do not distinguish between humanitarian and commercial goods.

3. **Erez**.

- a. *Movement of people* (workers and traders) to and from Israel/the West Bank. Erez is the primary crossing point for people into and out of the Gaza Strip. .
- b. Commercial goods traffic to and from Israel/the West Bank. Erez is a back up for commercial goods movement (for use when Karni is closed). Thus there are no scheduled working days for goods.
- c. *Humanitarian movement.* International humanitarian staff may cross with prior agreement but are not included in the AMA report.

4. Sufa.

a. Commercial goods, specifically aggregates for construction, although other commercial goods may be imported to the Gaza Strip through Sufa periodically. Sufa is reported as 'open' whenever it is open for aggregates, other commercial goods or humanitarian goods. There are no scheduled opening days or hours specified in the AMA.

5. Kerem Shalom.

- a. Humanitarian goods. Kerem Shalom is an alternative entry point for humanitarian goods.
- b. Commercial goods traffic to and from Israel/the West Bank. The Palestinian Authority has refused to accept Kerem Shalom as an alternative commercial crossing point as it is located in Israel. Kerem Shalom is reported as 'open' whenever it is open for humanitarian goods. There are no scheduled opening days or hours specified in the AMA.

6. General

The 'number of days experiencing a closure' is actually the number of days that a checkpoint is completely closed when it was scheduled to be open, for reasons other than a mutually agreed holiday. The agreement does not define a 'closure'. Where a checkpoint is closed for only a few hours during the day (or opens late/closes early) it is recorded as 'open'.