UNITED NATIONS



Report No. 69 Implementation of the Agreement on Movement and Access and Update on Gaza Crossings (25 June – 08 July 2008)

The United Nations is submitting the 69th bi-weekly report on the implementation of the 15 November 2005 Agreement on Movement and Access (AMA)¹, covering the period 25 June - 08 July 2008 (Annex)². In light of the closure of Gaza, this report also monitors movement and access through other crossings not included in the AMA.

Summary:

AMA Benchmarks:

- Rafah crossing has remained closed for the movement of people for 395 working days. It was last open on 09 June 2007. However 570 Palestinians from Gaza, who were stranded on the Egyptian side of the border, were allowed to cross in, and 574 individuals, including patients and Egyptian nationals, were allowed to cross out.
- **Karni** crossing has been closed since 12 June 2007 for the movement of goods in and out of Gaza. The single-lane conveyor belt/chute for wheat, grain and animal feed was open on five days (30 June, 02, 03, 07 and 08 July) compared to six days in the previous reporting period. 338 truckloads of grain and animal feed entered Gaza, via the conveyor belt, compared to 421 in the previous reporting period.
- **Erez** crossing has remained closed for more than two years since March 2006 for workers, and for more than a year, since 12 June 2007, for all other Palestinians, except for a limited number of Palestinian traders, aid workers and medical cases who have been granted special permits. For these persons, Erez crossing was partially open 12 out of the 14 scheduled days.
- The number of obstacles to movement in the West Bank has increased to 609 from 605, the figure from the previous reporting period. Overall, the figure of 609 represents an increase of 233 obstacles (62.0%) over the AMA baseline figure of August 2005.
- Convoys between the Gaza Strip and the West Bank:

Truck convoys Implementation now 30 months overdue (since mid-January 2006).

Bus convoys Implementation now 31 months overdue (since mid-December 2005).

• Ports:

Seaport Awaiting GoI assurance of non-interference with the seaport operation.

Airport Awaiting commencement of discussions since November 2005.

Non-AMA Crossings:

- **Sufa** crossing was open on 7 days compared to 11 days in the previous reporting period, during which 465 truckloads, including 65.5 from humanitarian agencies, were allowed into Gaza.
- **Kerem Shalom** crossing remained closed during the reporting period. It was last opened on 19 April 08.
- **Nahal Oz crossing** was open partially on 8 out of 10 scheduled days. 152,020 liters of petrol (10,858 lit/day), 1,600,020 liters of diesel (114,287 lit/day), 1,408 tonnes of cooking gas (100 tonnes/day) and 4,884,000 liters of industrial gas for the power plant (348,857/day) were allowed entry.
- Of note: Overall, 803 truckloads, including 65.5 truckloads from humanitarian agencies, were allowed into Gaza during this period compared to 1,042.5 truckloads allowed in during the previous reporting period. This constitutes a 23% decrease from the prior period.

The United Nations, through the OCHA oPt office, has assumed reporting responsibilities on the implementation of the AMA since April 2006.

² The AMA was negotiated by US Secretary of Condoleeza Rice and the Government of Israel (GOI) and the Palestinian Authority (PA) to promote peaceful economic development and improve the humanitarian situation on the ground. It represents the commitments of both the GOI and the PA to facilitate access and movement into/out and throughout the West Bank and Gaza Strip.

A. General update on Gaza Crossing Points

	Raf	ah (AMA) ^a	Ere	z (AMA) ^b	Kaı	ni (AMA) ^c	Kere	em Shalom ^d		Sufa ^e	Total
1.a. Goods - Gaza Strip		Primary; Closed since 12/06/08									
	Actual	% of Scheduled	Actual	% of Scheduled	Actual	% of Scheduled	Actual	% of Scheduled	Actual	% of Scheduled	
Days open in period	0.0	0.0%	12.0	100.0%	0.0	0.0%	0.0	0.0%	7.0	28.6%	19.0
Number of days experiencing closure	14.0	100.0%	0.0	0.0%	14.0	0.0%	12.0	100.0%	5.0	71.4%	45.0
Working hours (daily ave.)	0.0	-	0.0	0.0%	0.0	0.0%	0.0	0.0%	3.8	100.0%	3.8
Total working hours in period	0.0	-	0.0	0.0%	0.0	0.0%	0.0	0.0%	45.5	100.0%	45.5
Number of trucks out (daily ave.)	0.0	-	0.0	-	0.0	0.0%	0.0	-	0.0	-	0.0
Number of trucks in (daily ave.)	0.0	-	0.0	-	28.2	-	0.0	-	38.8	-	66.9
Security incidents on Palestinian side of the crossing	0.0	-	0.0	-	0.0	-	0.0	-	0.0	-	0.0

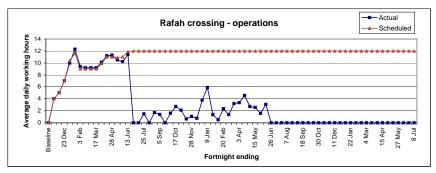
	Rafah (AMA) Primary; Closed since 09/06/08		Erez (AMA) Primary; Closed since 12/06/08		Kerem Shalom		Total
1.b. People - Gaza Strip							
	Actual	% of total	Actual	% of total	Actual	% of total	
Days open in period	0	0.0%	12	100.0%	-	-	12
Number of days experiencing closure	14	100.0%	0	0.0%	-	-	14
Total working hours in period	0	0.0%	-	-	-	-	0
Working hours (daily ave.)	0	0.0%	-	-	-	-	0
Travellers through crossing (daily ave.)	In	Out	Traders	Workers	-	-	
	41	41	23	0	-	-	

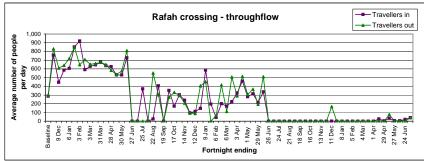
	Nahal Oz ^f			
1.c. Fuel - Gaza Strip				
	Actual	% of total		
Days open in period	8.0	80.0%		
Number of days experiencing closure	2.0	20.0%		
Total working hours in period	-	-		
Working hours (daily ave.)	-	-		
Total number of litres in period	n.a	n.a		
Number of litres (daily ave.)	n.a	n.a		

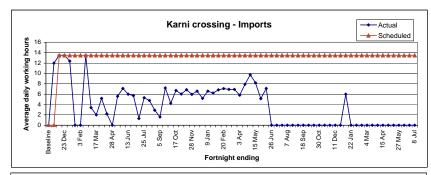
Background

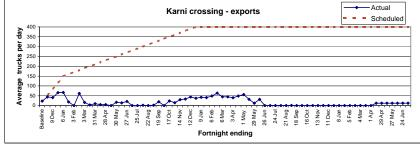
- a. Rafah crossing is Gaza's international terminal for passengers. It is scheduled to open 7 days per week, from 08:00 to 20:00 hours. Rafah has been closed since 10 June 2007.
- b. Erez crossing, the primary crossing point for workers, traders and humanitarian personnel, remains closed for all Palestinians as well as for Palestinian workers since 12 March 2006. A limited number of critical Palestinian humanitarian cases and senior traders have been permitted to cross subject to prior coordination with the IDF. Erez crossing is scheduled to open for Palestinians between 06:00 and 22:00 hours, seven days per week. On 12 October 2007, Israel announced that the crossing will close every week from 15:00 on Fridays until 07:00 on Sundays (6 days per week).
- c. Karni, the principal commercial crossing, is scheduled to operate six days per week. Since its closure on 12 June 2007, a single-lane conveyor belt transferring grain and animal feed operates on average two days per week. During the reporting period 338 truckloads of grain and animal feed were transferred to Gaza.
- d. Kerem Shalom has traditionally not had any scheduled operating days and was opened periodically for humanitarian goods only. However, since mid-June 2007, Kerem Shalom was opened by Israel to allow for the entry and occasional exit of humanitarian and commercial goods. Since 28 October 2007, Kerem Shalom is scheduled to open on 5 days per week from 08:00 until 16:00 hours.
- e. Sufa crossing, which was for aggregates and now is being used for basic commercial and humanitarian supplies, is scheduled to operate five days per week (closed Fridays and Saturdays), between 08:30 and 15:00 hours. On 28 October 2007, Israel announced the closure of Sufa crossing. Israel reopened Sufa on 23 December 2007.
- f. Nahal Oz, the crossing point for fuel, is scheduled to open 6 days per week, from 08:00 to 15:00 hours.

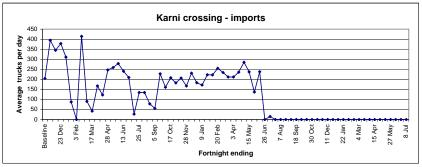
B. Trends Analysis of Gaza Crossings



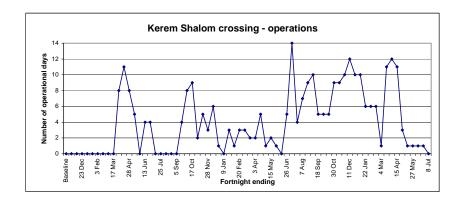


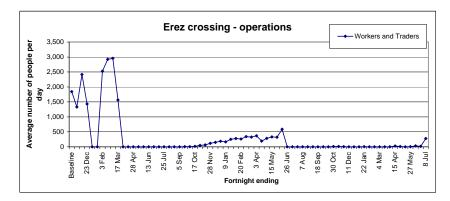


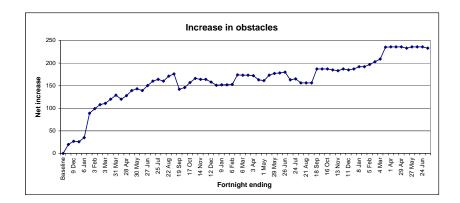




Trends Analysis of Gaza Crossings - Continued







C. Update on the implementation of additional benchmarks of the AMA

1. Karni (scheduled hours: Sunday-Friday, 08:00-20:00) - CLOSED SINCE 12 JUNE 2007							
Actual % of scheduled							
Utilization ratio ^a	n.a	n.a					
Number of Agricultural trucks out (daily ave.)	0	400					
Number of Non-Agricultural trucks out (daily ave.)	0	0.0					

a: Ratio of actual vs. planned working hours of scanners and cells.

2. General Management and Operations (West Bank and	Gaza Strip)			
2.a Management and Operations - Gaza Strip		•	YES/NO	
PA established clear operating procedures			YES	
Israel provided PA with population registry data		In	complete	
Liaison office established	Liaison office established			
PA established baggage limits			YES	
PA provided the 3rd party the list of names of workers at Rafah			YES	
Security working group established			YES	
PA customs officials clearing incoming cargo at Kerem Shalom			NO	
Kerem Shalom operating procedures being discussed		NO		
New and additional scanner installed at Karni by 31 December 200	New and additional scanner installed at Karni by 31 December 2005			
Common management system adopted by both parties	Common management system adopted by both parties			
New generation of x-ray equipment installed and used	New generation of x-ray equipment installed and used			
Passages protected on the Palestinian side of the border	Passages protected on the Palestinian side of the border			
Training pro	Training program in place			
Security equip	oment installed	Incomplete		
PA established a unified system of border management		Incomplete		
Management system developed for Karni applied to Erez and Kere	Management system developed for Karni applied to Erez and Kerem Shalom			
2.b Management and Operations - West Bank	Tarkumiya	Jalame	Sha'ar Ephraim	
Israel put in place similar arrangements to make West Bank passages fully operational	NO	NO	NO	
Operational procedures developed for those passages	YES	YES	YES	

a: New infrastructure has been put in place since the AMA was reached, however the current capacity (approximately 8 trucks/hour) does not meet AMA requirements for a capacity equivalent to Karni.

3. Gaza Strip Seaport (destroyed in 2001 by the IDF during construction)				
	YES/NO			
Gol assured donors that it will not interfere with operation of seaport / letter sent	NO			
Tripartite committee to develop security and other arrangements for the port established	NO			

4. Gaza Strip Airport (closed by Israel in Feb 2001 and destroyed in Dec 2001; renovated and vandalized in July 2007)				
	YES/NO			
Discussions continuing on security, construction and operations issues	NO			

Update: 25 June - 08 July 08

oys/					YES/NO
	Bus convoys established by December 15 2005				NO
	Truck convoys established by January 15 2006				NO
	Detailed implementation arrangements worked out				NO
	Buses (both directions - ave. in period)		0		
	Number of convoys per day		0		
	Number of people per day		0		
	Trucks (both directions - ave. in period)		0		
	Number of convoys per day		0		
	Number of trucks per day		0		

duction			YES/NO				
Work ongoing to establish a plan to reduce obstacles Plan to reduce obstacles completed by 31 December 2005							
Current Baseline 9 count (1 Aug 05) ^d							
Number of identified obstacles ^c	609	376	62.0%				
of which mar	ned 88	59	49.2%				
of which unmar	ned 521	317	64.4%				
			-				
Breakdown, by type of obstacle	Current count	Changes since previous period	Areas affecte				
Checkpo	ints 71	71					
Partial Checkpo	ints 17	17					
Earthmou	nds 239	234					
Road G	ates 86	85					
Roadble	ocks 70	70					
Earthy	alls 33	33					
Trend	hes 18	17					
Roadbar	iers 75	75					

c: Since 15 September 2007, OCHA does not count checkpoints on the Green Line in the total closure number. The figures reported here are based on field observations updating a quarterly comprehensive field survey count.

d: This first figure was agreed upon by OCHA and the IDF in August 2005 and is used as the baseline for the AMA.

Technical notes to the Report on the Implementation of the Agreement on Movement and Access

The AMA is primarily concerned with the movement of Palestinians and commercial goods traffic into and out of the Gaza Strip. However, movement of humanitarian workers and goods across some of the checkpoints is also included in some of the figures. To clarify the reporting figures, an explanation of the AMA report for each crossing follows:

- 1. **Rafah**. Rafah crossing was opened by 25 November 2005, as scheduled in the AMA. It is monitored by the EU Border Assistance Mission (EU BAM). There are two aspects of movement through Rafah monitored by the AMA report:
 - a. *Movement of people* into and out of Egypt. The AMA report details only Palestinian ID card holder movement. The AMA reports the crossing open only when it is open for Palestinian ID card holders. Others may cross with prior agreement.
 - b. Commercial goods traffic export to Egypt. To date there has been no movement of commercial goods through Rafah.

The EU-BAM monitors are based in Israel and travel to Rafah via Kerem Shalom when both Rafah and Kerem Shalom are open.

2 Karni

- a. Commercial goods traffic. Karni is the primary crossing point for commercial goods into and out of the Gaza Strip. The crossing point is reported 'open' if it is open for imports and/or exports. The AMA states that the target for the number of trucks passing through Karni out of the Gaza Strip was 150 by the end of 2005, rising to a target of 400 by the end of 2006. Thus, the scheduled figure in the table on page 3 is set at 150 (the agreed minimum) but the graphical representation of the target in the trend analysis (page 6) shows a dotted line rising to 400 from December 2006.
- b. *Movement of people* to and from Israel/the West Bank. Karni is a back up for personnel movement (for use when Erez is closed). Thus, there are no scheduled working days for personnel movement.
- c. Humanitarian goods. Karni is also a crossing point for humanitarian goods into the Gaza Strip. The truckloads of 'goods in' reported on page 2 include both commercial and humanitarian goods. Current data sources do not distinguish between humanitarian and commercial goods.

3. **Erez**.

- a. *Movement of people* (workers and traders) to and from Israel/the West Bank. Erez is the primary crossing point for people into and out of the Gaza Strip. .
- b. Commercial goods traffic to and from Israel/the West Bank. Erez is a back up for commercial goods movement (for use when Karni is closed). Thus there are no scheduled working days for goods.
- c. *Humanitarian movement*. International humanitarian staff may cross with prior agreement but are not included in the AMA report.

4. Sufa.

a. Commercial goods, specifically aggregates for construction, although other commercial goods may be imported to the Gaza Strip through Sufa periodically. Sufa is reported as 'open' whenever it is open for aggregates, other commercial goods or humanitarian goods. There are no scheduled opening days or hours specified in the AMA.

5. Kerem Shalom.

- a. Humanitarian goods. Kerem Shalom is an alternative entry point for humanitarian goods.
- b. Commercial goods traffic to and from Israel/the West Bank. The Palestinian Authority has refused to accept Kerem Shalom as an alternative commercial crossing point as it is located in Israel. Kerem Shalom is reported as 'open' whenever it is open for humanitarian goods. There are no scheduled opening days or hours specified in the AMA.

6 General

The 'number of days experiencing a closure' is actually the number of days that a checkpoint is completely closed when it was scheduled to be open, for reasons other than a mutually agreed holiday. The agreement does not define a 'closure'. Where a checkpoint is closed for only a few hours during the day (or opens late/closes early) it is recorded as 'open'.