

## Report No. 70 Implementation of the Agreement on Movement and Access and Update on Gaza Crossings (09- 22 July 2008)

The United Nations is submitting the  $70^{\text{th}}$  bi-weekly report on the implementation of the 15 November 2005 Agreement on Movement and Access (AMA)<sup>1</sup>, covering the period 09-22 July 2008 (Annex)<sup>2</sup>. In light of the closure of Gaza, this report also monitors movement and access through other crossings not included in the AMA.

## Summary:

## AMA Benchmarks:

- **Rafah** crossing has remained closed for the movement of people for 409 working days since 10 June 2007. However, 27 Palestinians from Gaza were exceptionally allowed to cross out when the crossing was temporarily opened for a few hours on 15 July. Nobody was allowed to cross in during the entire reporting period.
- **Karni** crossing is closed since 12 June 2007 for the movement of goods in and out of Gaza. The single-lane conveyor belt/chute located outside the compound, was operational for the import of cereals and animal feed on nine days (10, 13, 14, 15,16,17,20, 21 and 22 July). The conveyor belt/chute was operational on six days for gravel imports (five days in the previous reporting period). Overall, 1,548 truckloads of cereals, animal feed and gravel (1,361 truckloads) entered Gaza, via the conveyor belt, compared to 338 in the previous reporting period.
- **Erez** crossing has remained closed for more than two years now, being since March 2006 for workers, and more than a year, since 12 June 2007, for all other Palestinians, except for a limited number of Palestinian traders, aid workers and medical cases who have been granted special permits. For these persons, Erez crossing was partially open 12 out of the 14 scheduled days.
- **Obstacles to movement in the West Bank** has increased from 609 reported during the previous reporting period to 610. Overall, the figure of 610 represents an increase of 234 obstacles (62.2%) over the baseline figure (376) of August 2005.
- Convoys between the Gaza Strip and the West Bank:

Truck convoys Implementation now 30 months overdue (since mid-January 2006).

**Bus convoys** Implementation now 31 months overdue (since mid-December 2005).

• Ports:

SeaportAwaiting GoI assurance of non-interference with the seaport operation.AirportAwaiting commencement of discussions since November 2005.

## **Non-AMA Crossings:**

- **Sufa** crossing was open on 12 days compared to 7 days in the previous reporting period, during which 853.5 truckloads, including 161 from humanitarian agencies, were allowed into Gaza.
- Kerem Shalom crossing was closed on all days during the reporting period. It was last open on 19 April 08.
- Nahal Oz crossing was open on 11 out of 12 scheduled days including three days in which it was partially opened. 267,570 litres of petrol (19,112 lit/day), 2,047,420 litres of diesel (116,244 lit/day), 2006 tonnes of cooking gas (143tonnes/day) and 4,200,800 litres of industrial gas for the power plant (300,005/day) were allowed entry.
- **Of note:** Overall, 2,401 truckloads, including 161 truckloads from humanitarian agencies, were allowed into Gaza during this period compared to 803 truckloads allowed in during the previous reporting period.

<sup>&</sup>lt;sup>1</sup> The United Nations, through the OCHA oPt office, has assumed reporting responsibilities on the implementation of the AMA since April 2006. <sup>2</sup> The AMA was negotiated, by US Secretary of State Condoleezza Rice, between the Government of Israel (GOI) and the Palestinian Authority (PA) to promote peaceful economic development and improve the humanitarian situation on the ground. It represents the commitments of both the GOI and the PA to facilitate access and movement into/out and throughout the West Bank and Gaza.

### A. General update on Gaza Crossing Points

|  | Raf    | ah (AMA) <sup>a</sup>             | Ere    | z (AMA) <sup>b</sup> |        | ni (AMA) <sup>c</sup> |        |                | Sufa <sup>®</sup> |                | Total |
|--|--------|-----------------------------------|--------|----------------------|--------|-----------------------|--------|----------------|-------------------|----------------|-------|
| 1.a. Goods - Gaza Strip                                |        | Primary; Closed since<br>12/06/08 |        |                      |        |                       |        |                |                   |                |       |
|  | Actual | % of Scheduled                    | Actual | % of Scheduled       | Actual | % of Scheduled        | Actual | % of Scheduled | Actual            | % of Scheduled |       |
| Days open in period                                    | 1.0    | 4.0%                              | 12.0   | 100.0%               | 0.0    | 0.0%                  | 0.0    | 0.0%           | 12.0              | 100.0%         | 25.0  |
| Number of days experiencing closure                    | 13.0   | 92.9%                             | 0.0    | 0.0%                 | 14.0   | 0.0%                  | 12.0   | 100.0%         | 0.0               | 0.0%           | 39.0  |
| Working hours (daily ave.)                             | 0.0    | -                                 | 0.0    | 0.0%                 | 0.0    | 0.0%                  | 0.0    | 0.0%           | 6.5               | 100.0%         | 6.5   |
| Total working hours in period                          | 0.0    | -                                 | 0.0    | 0.0%                 | 0.0    | 0.0%                  | 0.0    | 0.0%           | 78.0              | 100.0%         | 78.0  |
| Number of trucks out (daily ave.)                      | 0.0    | -                                 | 0.0    | -                    | 0.0    | 0.0%                  | 0.0    | -              | 0.0               | -              | 0.0   |
| Number of trucks in (daily ave.)                       | 0.0    | -                                 | 0.0    | -                    | 15.6   | -                     | 0.0    | -              | 71.2              | -              | 86.8  |
| Security incidents on Palestinian side of the crossing | 0.0    | -                                 | 0.0    | -                    | 0.0    | -                     | 0.0    | -              | 0.0               | -              | 0.0   |

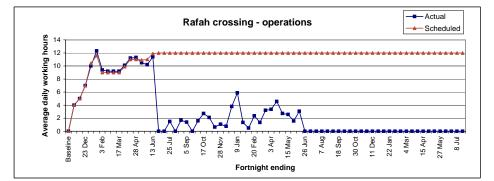
| 1.b. People - Gaza Strip                 | Rafah (AMA)<br>Primary; Closed since<br>09/06/08 |            | Erez (AMA)<br>Primary; Closed since<br>12/06/08 |            | Kerem Shalom |            | Total       |
|--|--|------------|---|------------|--------------|------------|-------------|
|  | Actual   | % of total | Actual  | % of total | Actual       | % of total |             |
| Days open in period                      | 1  | 7.7%       | 12  | 100.0%     | -            | -          | 13          |
| Number of days experiencing closure      | 13   | 100.0%     | 0   | 0.0%       | -            | -          | 13          |
| Total working hours in period            | 12   | 0.0%       | -   | -          | -            | -          | 12          |
| Working hours (daily ave.)               | 0.8571   | 0.0%       | -   | -          | -            | -          | 0.857142857 |
| Travellers through crossing (daily ave.) | In   | Out        | Traders   | Workers    | -            | -          |             |
|  | 0  | 2          | 11  | 0          | -            | -          |             |

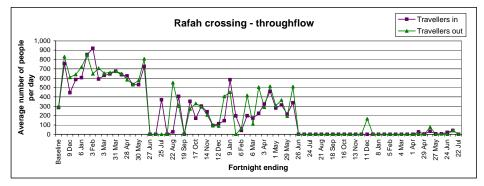
|                                     | Nahal Oz <sup>f</sup> |            |  |  |
|-------------------------------------|-----------------------|------------|--|--|
| 1.c. Fuel - Gaza Strip              |                       |            |  |  |
|                                     | Actual                | % of total |  |  |
| Days open in period                 | 8.0                   | 80.0%      |  |  |
| Number of days experiencing closure | 2.0                   | 20.0%      |  |  |
| Total working hours in period       | -                     | -          |  |  |
| Working hours (daily ave.)          | -                     | -          |  |  |
| Total number of litres in period    | n.a                   | n.a        |  |  |
| Number of litres (daily ave.)       | n.a                   | n.a        |  |  |

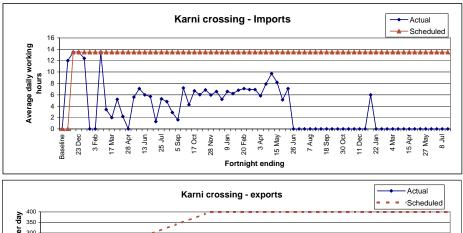
#### Background

- a. Rafah crossing is Gaza's international terminal for passengers. It is scheduled to open 7 days per week, from 08:00 to 20:00 hours. Rafah has been closed since 10 June 2007.
- b. Erez crossing, the primary crossing point for workers, traders and humanitarian personnel, remains closed for all Palestinians as well as for Palestinian workers since 12 March 2006. A limited number of critical Palestinian humanitarian cases and senior traders have been permitted to cross subject to prior coordination with the IDF. Erez crossing is scheduled to open for Palestinians between 06:00 and 22:00 hours, seven days per week. On 12 October 2007, Israel announced that the crossing will close every week from 15:00 on Fridays until 07:00 on Sundays (6 days per week).
- c. Karni, the principal commercial crossing, is scheduled to operate six days per week. Since its closure on 12 June 2007, a single-lane conveyor belt transferring grain and animal feed operates on average two days per week. During the reporting period 187 truckloads of grain and animal feed were transferred to Gaza.
- d. Kerem Shalom has traditionally not had any scheduled operating days and was opened periodically for humanitarian goods only. However, since mid-June 2007, Kerem Shalom was opened by Israel to allow for the entry and occasional exit of humanitarian and commercial goods. Since 28 October 2007, Kerem Shalom is scheduled to open on 5 days per week from 08:00 until 16:00 hours.
- e. Sufa crossing, which was for aggregates and now is being used for basic commercial and humanitarian supplies, is scheduled to operate five days per week (closed Fridays and Saturdays), between 08:30 and 15:00 hours. On 28 October 2007, Israel announced the closure of Sufa crossing. Israel reopened Sufa on 23 December 2007.
- f. Nahal Oz, the crossing point for fuel, is scheduled to open 6 days per week, from 08:00 to 15:00 hours.

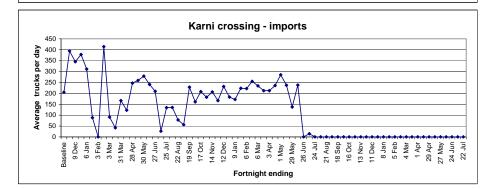
## B. Trends Analysis of Gaza Crossings



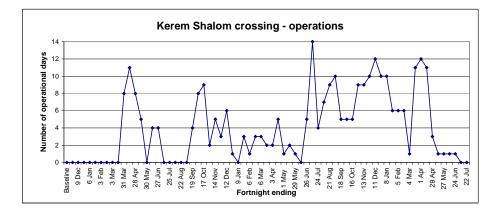


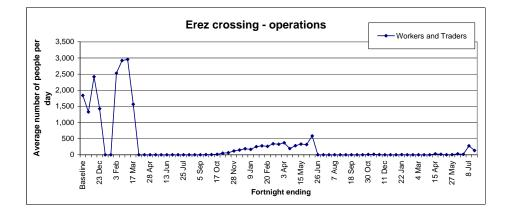


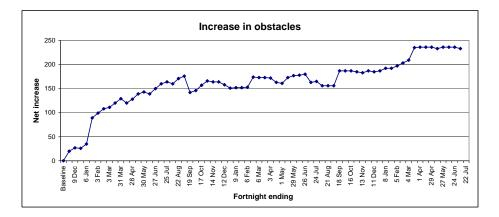




## Trends Analysis of Gaza Crossings - Continued







# C. Update on the implementation of additional benchmarks of the AMA

| . Karni (scheduled hours: Sunday-Friday, 08:00-20:00) - CLOSED SINCE 12 JUNE 2007 |        |                |  |  |  |
|---|--------|----------------|--|--|--|
|   | Actual | % of scheduled |  |  |  |
| Utilization ratio <sup>a</sup>  | n.a    | n.a            |  |  |  |
| Number of Agricultural trucks out (daily ave.)                                    | 0      | 400            |  |  |  |
| Number of Non-Agricultural trucks out (daily ave.)                                | 0      | 0.0            |  |  |  |

a: Ratio of actual vs. planned working hours of scanners and cells.

| anagement and Operations - Gaza Strip  |                   |            | YES/NO       |  |
|--|-------------------|------------|--------------|--|
| PA established clear operating procedures  |                   |            | YES          |  |
| Israel provided PA with population registry data   |                   | Ir         | ncomplete    |  |
| Liaison office established   |                   |            | YES          |  |
| PA established baggage limits  |                   |            | YES          |  |
| PA provided the 3rd party the list of names of workers at Rafah                          |                   |            | YES          |  |
| Security working group established   |                   |            | YES          |  |
| PA customs officials clearing incoming cargo at Kerem Shalom                             |                   |            | NO           |  |
| Kerem Shalom operating procedures being discussed  |                   |            | NO           |  |
| New and additional scanner installed at Karni by 31 December 20                          | 005               | NO         |              |  |
| Common management system adopted by both parties   |                   | Incomplete |              |  |
| New generation of x-ray equipment installed and used                                     |                   | Incomplete |              |  |
| Passages protected on the Palestinian side of the border                                 |                   | Incomplete |              |  |
| Training µ   | program in place  | Incomplete |              |  |
| Security equ   | uipment installed | Incomplete |              |  |
| PA established a unified system of border management                                     |                   | Incomplete |              |  |
| Management system developed for Karni applied to Erez and Ke                             | rem Shalom        |            | NO           |  |
| anagement and Operations - West Bank   | Tarkumiya         | Jalame     | Sha'ar Ephra |  |
| Israel put in place similar arrangements to make West Bank<br>passages fully operational | NO                | NO         | NO           |  |
| Operational procedures developed for those passages                                      | YES               | YES        | YES          |  |

a: New infrastructure has been put in place since the AMA was reached, however the current capacity (approximately 8 trucks/hour) does not meet AMA requirements for a capacity equivalent to Karni.

| 3. Gaza Strip Seaport (destroyed in 2001 by the IDF during construction)                 |        |  |  |  |
|--|--------|--|--|--|
|  | YES/NO |  |  |  |
| Gol assured donors that it will not interfere with operation of seaport / letter sent    | NO     |  |  |  |
| Tripartite committee to develop security and other arrangements for the port established | NO     |  |  |  |

| 4. Gaza Strip Airport (closed by Israel in Feb 2001 and destroyed in Dec 2001; renovated and vandalized in July 2007) |        |  |  |  |
|---|--------|--|--|--|
|   | YES/NO |  |  |  |
| Discussions continuing on security, construction and operations issues  | NO     |  |  |  |

| ivoys                    |                         |   |   | YES/NO |
|--------------------------|-------------------------|---|---|--------|
| Bus convoys establishe   | d by December 15 2005   |   |   | NO     |
| Truck convoys establish  | ed by January 15 2006   |   |   | NO     |
| Detailed implementation  | arrangements worked out |   |   | NO     |
| Buses (both directions - | ave. in period)         | 0 |   |        |
| Number of convoys per    | day                     | 0 | 7 |        |
| Number of people per d   | ay                      | 0 | 7 |        |
| Trucks (both directions  | - ave. in period)       | 0 |   |        |
| Number of convoys per    | day                     | 0 |   |        |
| Number of trucks per da  | ау                      | 0 | 7 |        |

| luction  |                  |                                     | YES/NO                      |  |  |
|--|------------------|-------------------------------------|-----------------------------|--|--|
| Work ongoing to establish a plan to reduce obstacles   |                  |                                     | NO                          |  |  |
| Plan to reduce obstacles completed by 31 December 2005 |                  |                                     |                             |  |  |
|  |                  |                                     |                             |  |  |
|  | Current<br>count | Baseline<br>(1 Aug 05) <sup>d</sup> | % increase over<br>baseline |  |  |
| Number of identified obstacles <sup>c</sup>            | 610              | 376                                 | 62.2%                       |  |  |
| of which manned  | 88               | 59                                  | 49.2%                       |  |  |
| of which unmanned                                      | 522              | 317                                 | 64.7%                       |  |  |
|  |                  |                                     | -                           |  |  |
| Breakdown, by type of obstacle                         | Current count    | Previous period count               | Changes                     |  |  |
| Checkpoints  | 71               | 71                                  |                             |  |  |
| Partial Checkpoints                                    | 17               | 17                                  |                             |  |  |
| Earthmounds  | 240              | 239                                 |                             |  |  |
| Road Gates   | 86               | 86                                  |                             |  |  |
| Roadblocks   | 70               | 70                                  |                             |  |  |
| Earthwalls   | 33               | 33                                  |                             |  |  |
| Trenches   | 18               | 18                                  |                             |  |  |
| Roadbarriers   | 75               | 75                                  |                             |  |  |

c: Since 15 September 2007, OCHA does not count checkpoints on the Green Line in the total closure number. The figures reported here are based on field observations updating a quarterly comprehensive field survey count.

d: This first figure was agreed upon by OCHA and the IDF in August 2005 and is used as the baseline for the AMA.