

Report No. 85 Implementation of the Agreement on Movement and Access and Update on Gaza Crossings (04 - 17 Feb 09)

The United Nations is submitting the 85th bi-weekly report on the implementation of the 15 November 2005 Agreement on Movement and Access (AMA)¹, covering the period 04 – 17 Feb 09 (Annex)². In light of the closure of Gaza, this report also monitors movement and access through other crossings not included in the AMA.

Summary:

AMA Benchmarks:

- Rafah crossing has remained closed for the movement of people for 619 working days. It was last open for public use on 09 June 2007. However, the crossing was partially open on an exceptional basis for passengers on all days during the reporting period, allowing 448 Palestinians including many medical cases to cross out of Gaza, and 544 to cross in, compared to 2,199 departures and 1,445 arrivals in the previous reporting period. Rafah crossing was also partially open on one day for the inflow of humanitarian supplies 7 truckloads of medical and relief supplies were allowed in during the reporting period, a large decrease compared to 104 allowed in during the previous reporting period.
- **Karni** crossing has remained closed since 12 June 2007 for the movement of goods in and out of Gaza. The conveyor belt/chute for cereals/animal feed was open on nine days (4,5,8,9,11,12,15,16, and 17 February), the same number of days as reported in the previous reporting period. A total of 342 truckloads of cereals/animal feed, were allowed to enter Gaza, via the conveyor belt, a large decrease compared to 701 in the previous reporting period. Neither gravel nor bulk cement were allowed entry during this period. Gravel and bulk cement were last allowed into Gaza on 26 and 29 Oct 08 respectively.
- Erez crossing has remained closed for more than two years since March 2006 for workers, and more than a year, since 12 June 2007, for all other Palestinians, except for a limited number of Palestinian traders, aid workers and medical cases who have been granted special permits. For these persons, Erez crossing was partially open on 12 out of the 14 sche duled days. No traders were allowed out during the reporting period, and an average of 10 medical cases per day were allowed to cross out, an increase compared to 4 cases per day reported in the previous reporting period.
- **Obstacles to movement in the West Bank** has decreased from 628 reported during the previous reporting period to 626. Overall, the figure of 628 represents an increase of 250 obstacles (66.5%) over the baseline figure (376) of August 2005.
- Convoys between the Gaza Strip and the West Bank:

Truck convoys Implementation now 37 months overdue (since mid-January 2006).

Bus convoys Implementation now 38 months overdue (since mid-December 2005).

• Ports:

Seaport Awaiting GoI assurance of non-interference with the seaport operation.

Airport Awaiting commencement of discussions since November 2005.

Non-AMA Crossings:

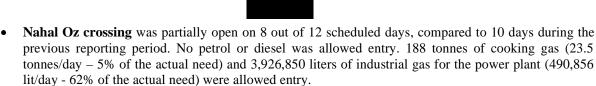
- **Sufa** crossing remained closed during the whole reporting period. It was last open on 12 Sept 08.
- **Kerem Shalom** crossing was open on eleven days, the same as reported during the previous reporting period. A total of 1,152.5 truckloads of goods, including 627.5 for humanitarian aid agencies, were allowed in, compared to 1,071.5 reported during the previous reporting period. One truckload of carnations was allowed to be exported through Kere m Shalom Crossing on 12 February, being the first export out of the Gaza Strip since 18 January 08.

¹ The United Nations, through the OCHA oPt office, has assumed reporting responsibilities on the implementation of the AMA since April 2006.

² The AMA was negotiated by US Secretary of State Condoleezza Rice, between the Government of Israel and the Palestinian Authority to promote peaceful economic development and improve the humanitarian situation on the ground. It represents the commitments of both the Government of Israel and the Palestinian Authority to facilitate access and movement into/out and throughout the West Bank and Gaza Strip.

UNITED NATIONS





• Of note: Overall, 1,501.5 truckloads of goods, including 634.5 truckloads from humanitarian agencies (*including 7 through Rafah crossing*), were allowed entry to Gaza during this period, a decrease compared to 1,877 truckloads allowed in during the previous reporting period.

A. General update on Gaza Crossing Points

	Raf	ah (AMA) ^a	Ere	z (AMA) ^b	Kar	ni (AMA) ^c	Kere	m Shalom ^d		Sufa ^e	Total	
1.a. Goods - Gaza Strip		Primary; Closed since 12/06/08										
	Actual	% of Scheduled	Actual	% of Scheduled	Actual	% of Scheduled	Actual	% of Scheduled	Actual	% of Scheduled		
Days open in period	14.0	37.8%	12.0	100.0%	0.0	0.0%	11.0	91.7%	0.0	0.0%	37.0	
Number of days experiencing closure	0.0	0.0%	0.0	0.0%	14.0	0.0%	1.0	8.3%	12.0	0.0%	27.0	
Working hours (daily ave.)	0.0	-	0.0	0.0%	0.0	0.0%	7.3	100.0%	0.0	0.0%	7.3	
Total working hours in period	0.0	-	0.0	0.0%	0.0	0.0%	88.0	100.0%	0.0	0.0%	88.0	
Number of trucks out (daily ave.)	0.0	-	0.0	-	0.0	0.0%	0.0	-	0.0	-	0.0	
Number of trucks in (daily ave.)	0.0	-	0.0	-	28.5	-	96.0	-	0.0	-	124.5	
Security incidents on Palestinian side of the crossing	0.0	-	0.0	-	0.0	-	0.0	-	0.0	-	0.0	

	Rafah (AMA) Primary; Closed since 09/06/08		Erez (AMA) Primary; Closed since 12/06/08		Kerem Shalom		Total
1.b. People - Gaza Strip							
	Actual	% of total	Actual	% of total	Actual	% of total	
Days open in period	14		12	100.0%	-	-	26
Number of days experiencing closure	0	100.0%	0	0.0%	-	-	0
Total working hours in period	168	0.0%	-	-	-	-	168
Working hours (daily ave.)	12	0.0%	-	-	-	-	12.0000
Travellers through crossing (daily ave.)	In	Out	Traders	Workers	-	-	
	39	32	0	0	-	-	

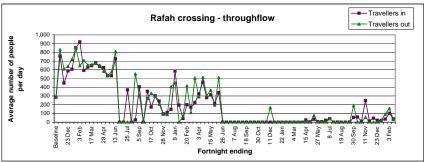
	Nahal Oz ^f			
1.c. Fuel - Gaza Strip				
	Actual	% of total		
Days open in period	8.0	80.0%		
Number of days experiencing closure	4.0	20.0%		
Total working hours in period	-	-		
Working hours (daily ave.)	-	-		
Total number of litres in period	n.a	n.a		
Number of litres (daily ave.)	n.a	n.a		

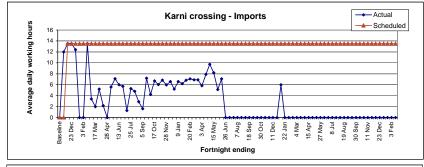
Background

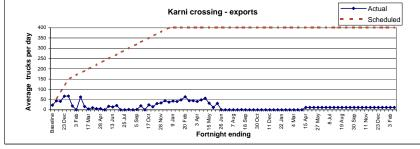
- a. Rafah crossing is Gaza's international terminal for passengers. It is scheduled to open 7 days per week, from 08:00 to 20:00 hours. Rafah has been closed for public since 10 June 2007.
- b. Erez crossing, the primary crossing point for workers, traders and humanitarian personnel, remains closed for all Palestinians as well as for Palestinian workers since 12 March 2006. A limited number of critical Palestinian humanitarian cases and senior traders have been permitted to cross subject to prior coordination with the IDF. Erez crossing is scheduled to open for Palestinians between 06:00 and 22:00 hours, seven days per week. On 12 October 2007, Israel announced that the crossing will close every week from 15:00 on Fridays until 07:00 on Sundays (6 days per week).
- c. Karni, the principal commercial crossing, is scheduled to operate six days per week. Since its closure on 12 June 2007, a single-lane conveyor belt transferring grain and animal feed operates on average two days per week. During the reporting period 342 truckloads of grain and animal feed were transferred to Gaza. Grain was transferred by a conveyor belt and not through an opening of the crossing itself.
- d. Kerem Shalom has traditionally not had any scheduled operating days and was opened periodically for humanitarian goods only. However, since mid-June 2007, Kerem Shalom was opened by Israel to allow for the entry and occasional exit of humanitarian and commercial goods. Kerem Shalom is scheduled to open on 6 days per week from 08:00 until 16:00 hours.
- e. Sufa crossing, which was for aggregates and now is being used for basic commercial and humanitarian supplies, is scheduled to operate five days per week (closed Fridays and Saturdays), between 08:30 and 15:00 hours. On 28 October 2007, Israel announced the closure of Sufa crossing. Israel reopened Sufa on 23 December 2007. However, Sufa Crossing has been closed since 13 Sept 08 for unknown reasons.
- f. Nahal Oz, the crossing point for fuel, is scheduled to open 6 days per week, from 08:00 to 15:00 hours.

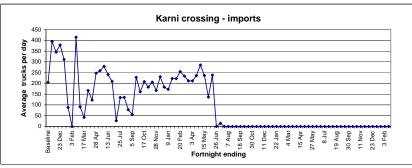
B. Trends Analysis of Gaza Crossings



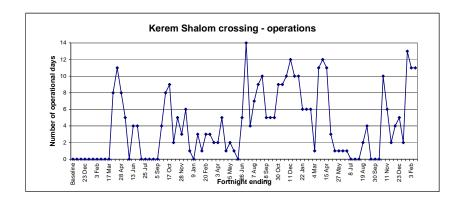


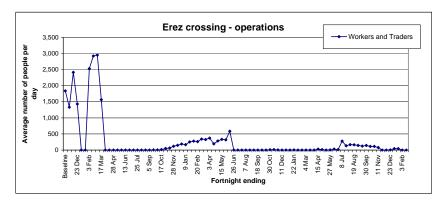


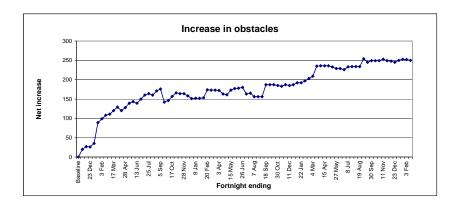




Trends Analysis of Gaza Crossings - Continued







Update: 04 February 09 - 17 February 09

C. Update on the implementation of additional benchmarks of the AMA

. Karni (scheduled hours: Sunday-Friday, 08:00-20:00) - CLOSED SINCE 12 JUNE 2007					
	Actual	% of scheduled			
Utilization ratio ^a	n.a	n.a			
Number of Agricultural trucks out (daily ave.)	0	400			
Number of Non-Agricultural trucks out (daily ave.)	0	0.0			

a: Ratio of actual vs. planned working hours of scanners and cells.

2. General Management and Operations (West Bank and	Gaza Strip)			
2.a Management and Operations - Gaza Strip	. /	,	YES/NO	
PA established clear operating procedures			YES	
Israel provided PA with population registry data		In	complete	
Liaison office established	Liaison office established			
PA established baggage limits			YES	
PA provided the 3rd party the list of names of workers at Rafah			YES	
Security working group established			YES	
PA customs officials clearing incoming cargo at Kerem Shalom			NO	
Kerem Shalom operating procedures being discussed		NO		
New and additional scanner installed at Karni by 31 December 200	New and additional scanner installed at Karni by 31 December 2005			
Common management system adopted by both parties	Common management system adopted by both parties		Incomplete	
New generation of x-ray equipment installed and used	New generation of x-ray equipment installed and used			
Passages protected on the Palestinian side of the border		In	complete	
Training pro	Training program in place			
Security equip	ment installed	Incomplete		
PA established a unified system of border management		Incomplete		
Management system developed for Karni applied to Erez and Kere	m Shalom	NO		
2.b Management and Operations - West Bank	Tarkumiya	Jalame	Sha'ar Ephraim	
Israel put in place similar arrangements to make West Bank passages fully operational	NO	NO	NO	
Operational procedures developed for those passages	YES	YES	YES	

a: New infrastructure has been put in place since the AMA was reached, however the current capacity (approximately 8 trucks/hour) does not meet AMA requirements for a capacity equivalent to Karni.

aza Strip Seaport (destroyed in 2001 by the IDF during construction)			
	YES/NO		
Gol assured donors that it will not interfere with operation of seaport / letter sent	NO		
Tripartite committee to develop security and other arrangements for the port established	NO		

4. Gaza Strip Airport (closed by Israel in Feb 2001 and destroyed in Dec 2001; renovated and vandalized in July 2007)				
<u> </u>	YES/NO			
Discussions continuing on security, construction and operations issues	NO			

Update: 04 February 09 - 17 February 09

Convoys			YES/NO
	Bus convoys established by December 15 2005		NO
	Truck convoys established by January 15 2006	NO	
	Detailed implementation arrangements worked out	NO	
	Buses (both directions - ave. in period)	0	
	Number of convoys per day	0	
	Number of people per day	0	
	Trucks (both directions - ave. in period)	0	
	Number of convoys per day	0	
	Number of trucks per day	0	

luction			YES/NO				
Work ongoing to establish a plan to reduce obstacles							
Plan to reduce obstacles completed by 31 December 2005							
	Current	Baseline	% increase or				
	count	(1 Aug 05) ^d	baseline				
Number of identified obstacles ^c	626	376	66.5%				
of which manned	93	59	57.6%				
of which unmanned	533	317	68.1%				
Breakdown, by type of obstacle	Current count	Previous period count	Changes				
Checkpoints	75	75					
Partial Checkpoints	18	18					
Earthmounds	223	221					
Road Gates	103	103					
Roadblocks	67	67					
Earthwalls	46	46					
Trenches	22	22					
Roadbarriers	74	74					

c: Since 15 September 2007, OCHA does not count checkpoints on the Green Line in the total closure number. The figures reported here are based on field observations updating a quarterly comprehensive field survey count.

d: This first figure was agreed upon by OCHA and the IDF in August 2005 and is used as the baseline for the AMA.