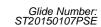
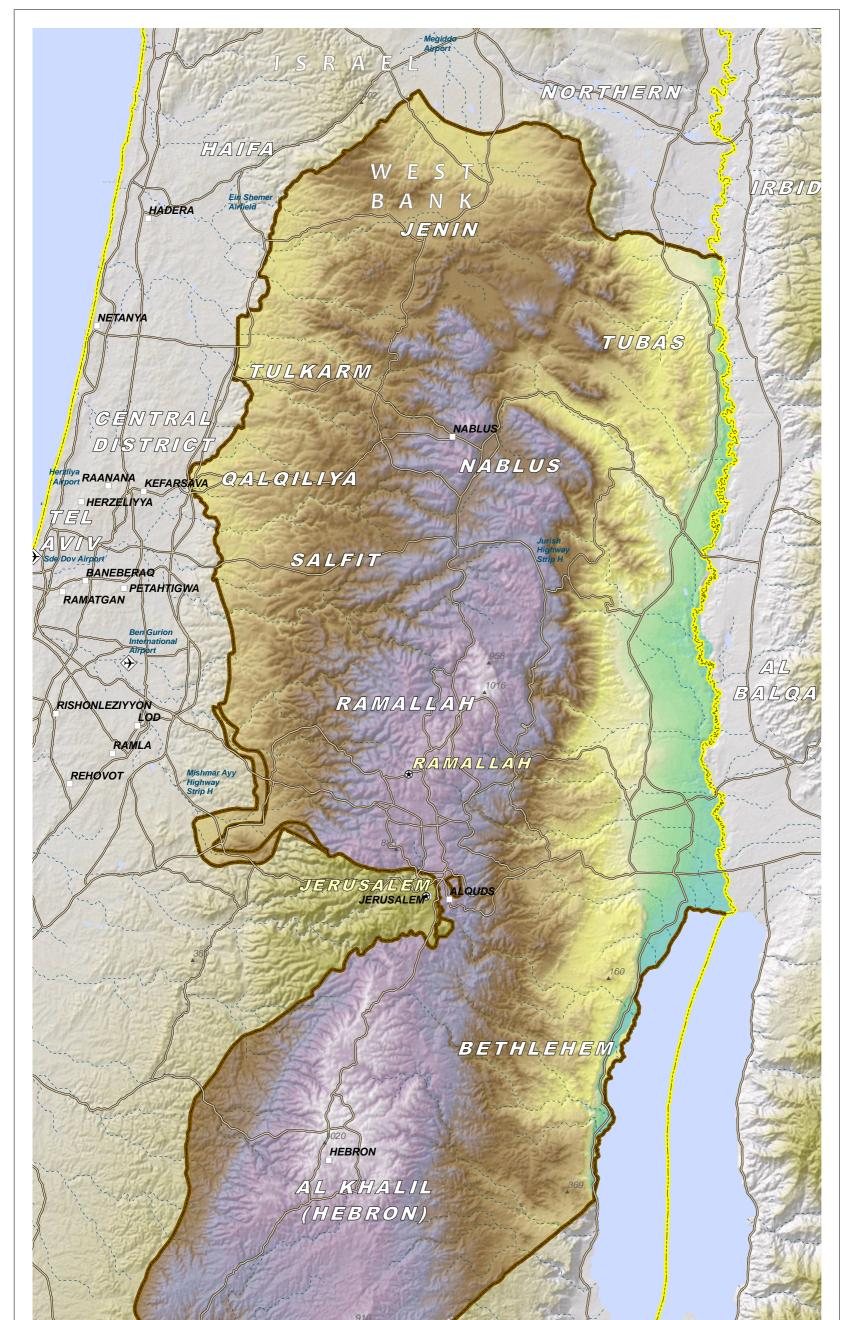
Production Date: 1/9/2015 Version 1.0









SOUTHERN

DISTRICT



This map illustrates the landscape and the topographic features in the West Bank, Occupied Palestinian Territory. Large towns and cities as well as airports, and roads within West Bank and its surrounding areas have also been identified. This is a preliminary analysis & has not yet been validated in the field. Please send ground feedback to UNITAR /





Low: -405

Elevation Data (1): Palestinian Ministry of Planning and Development Resolution: 5 m Source: UN-OCHA Elevation Data (2): Shuttle Radar Topography Missic

Elevation Data (2): Shuttle Radar Topography Mission (SRTM 3") Resolution: 90 m Copyright: USGS Road Data: ESRI

Other Data: USGS, UNCS, NASA, NGA
Analysis: UNITAR / UNOSAT
Production: UNITAR / UNOSAT
Analysis conducted with ArcGIS v10.2

Coordinate System: WGS 1984 UTM Zone 36N Projection: Transverse Mercator Datum: WGS 1984

The depiction and use of boundaries, geographic names and related data shown here are not warranted to be error-free nor do they imply official endorsement or acceptance by the United Nations. UNOSAT is a program of the United Nations Institute for Training and Research (UNITAR), providing satellite imagery and related geographic information, research and analysis to UN humanitarian and development agencies and their implementing partners.

This work by UNITAR/UNOSAT is licensed under a Creative Commons Attribution-NonCommercial-ShareAlike 3.0 Unported License.



24/7 Hotline: +41 76 487 4998 www.unitar.org/unosat